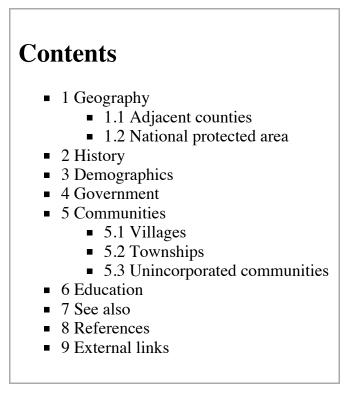
Monroe County, Ohio

From Wikipedia, the free encyclopedia

Monroe County is a county located in the state of Ohio. According to the 2010 census, it has a population of 14,642, which is a decrease of 3.5% from 15,180 in 2000.^[2] Its county seat is Woodsfield^[3] and is named for James Monroe, Secretary of State when the county was formed and later President of the United States.^[4]



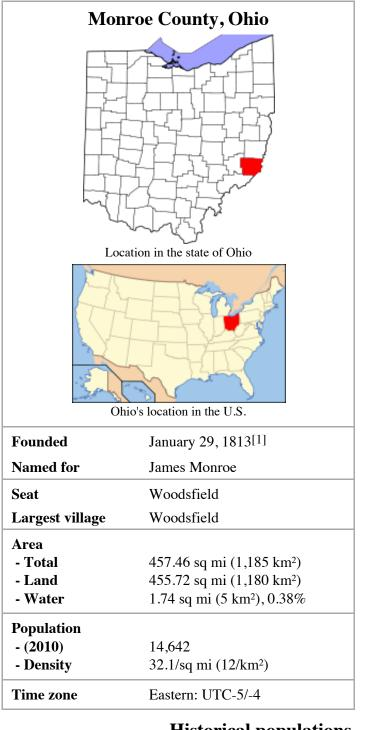
Geography

According to the 2010 census, the county has a total area of 457.46 square miles $(1,184.8 \text{ km}^2)$, of which 455.72 square miles $(1,180.3 \text{ km}^2)$ (or 99.62%) is land and 1.74 square miles (4.5 km^2) (or 0.38%) is water.^[5]

Adjacent counties

- Belmont County (north)
- Marshall County, West Virginia (northeast)
- Wetzel County, West Virginia (east)
- Tyler County, West Virginia (southeast)
- Washington County (south)
- Noble County (west)

National protected area



| Historical populations | | | | |
|------------------------|--------|--------|--|--|
| Census | Pop. | %± | | |
| 1820 | 4,645 | _ | | |
| 1830 | 8,768 | 88.8% | | |
| 1840 | 18,521 | 111.2% | | |
| 1850 | 28,351 | 53.1% | | |
| 1860 | 25,741 | -9.2% | | |
| 1870 | 25,779 | 0.1% | | |
| | | | | |

| Wayne National Forest (part) | | 26,496 | 2.8% |
|--|------|--------|--------|
| History | | 25,175 | -5.0% |
| | | 27,031 | 7.4% |
| | | 24,244 | -10.3% |
| Monroe County was formed on January 28, 1813 from portions of Belmont, | 1920 | 20,660 | -14.8% |
| Guernsey and Washington counties. It was named after James Monroe, a US Secretary of State and later fifth President of the United States. | | 18,426 | -10.8% |
| | | 18,641 | 1.2% |
| | | 15,362 | -17.6% |
| On or about December 20, 2011, Exxon Mobil Corp., a New Jersey petroleum company, via its subsidiary XTO Energy, acquired 20,056 acres of Monroe | | 15,268 | -0.6% |
| | | 15,739 | 3.1% |
| County Utica Shale gas leases from Beck Energy. ^[6] | | 17,382 | 10.4% |
| | 1990 | 15,497 | -10.8% |
| Demographics | 2000 | 15,180 | -2.0% |

As of the census^[7] of 2000, there were 15,180 people, 6,021 households, and 4,413 families residing in the county. The population density was 33 people per square mile (13/km²). There were 7,212 housing units at an average density of 16 per square mile (6/km²). The racial makeup of the county was 98.72% White, 0.26% Black or African American, 0.15% Native American, 0.07% Asian, 0.01% Pacific Islander, 0.11% from other races, and 0.67% from two or more races. 0.41% of the population were Hispanic or Latino of any race.

There were 6,021 households out of which 29.50% had children under the age of 18 living with them, 61.70% were married couples living together, 8.10% had a female householder with no husband present, and 26.70% were non-families. 24.00% of all households were made up of individuals and 11.50% had someone living alone who was 65 years of age or older. The average household size was 2.50 and the average family size was 2.96.



Monroe County Courthouse

In the county, the population was spread out with 23.60% under the age of 18, 7.10% from 18 to 24, 25.90% from 25 to 44, 27.20% from 45 to 64, and 16.30% who were 65 years of age or older. The median age was 41 years. For every 100 females there were 97.50 males. For every 100 females age 18 and over, there were 96.10 males.

The median income for a household in the county was \$30,467, and the median income for a family was \$36,297. Males had a median income of \$33,308 versus \$19,628 for females. The per capita income for the county was \$15,096. About 11.00% of families and 13.90% of the population were below the poverty line, including

18.30% of those under age 18 and 11.40% of those age 65 or over.

Government

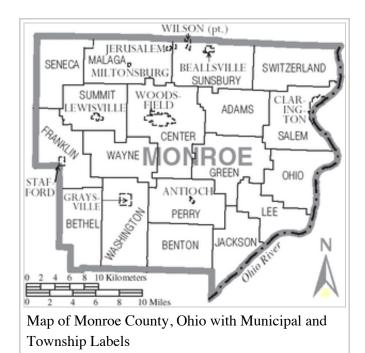
Main article: Ohio county government

Monroe County is served by the Monroe County District Library from its administrative offices in Woodsfield, Ohio; it also offers a bookmobile service.

In 2005, the library loaned more than 141,000 items to its 6,000 cardholders. Total holding are over 64,000 volumes with over 140 periodical subscriptions.^[8] This library is a member of the SOLO Regional Library System.

Communities

Villages



- Antioch
- Graysville
- Miltonsburg
- Stafford
- Wilson
- Woodsfield

- Beallsville Clarington
- Jerusalem Lewisville
- **Townships**
 - Adams
 - Benton
 - Bethel
 - Center
 - Franklin
- Malaga Ohio

Rinard Mills

Sycamore Valley

Green

Jackson

Lee

- Sunsbury
 - Switzerland
 - Washington
- Summit

Perry

Salem

Seneca

- Wayne
- **Unincorporated communities**
 - Cameron .
 - Hannibal Sardis
 - Laings
 - Malaga

Education

Monroe County contains the following schools through the Switzerland of Ohio Local School District:

- Elementary Schools
 - Beallsville Elementary School in Beallsville, Ohio
 - Hannibal Elementary School in Hannibal, Ohio
 - Sardis Elementary School (Ohio) in Sardis, Ohio
 - Skyvue Elementary School in Graysville, Ohio
 - Woodsfield Elementary School in Woodsfield, Ohio
 - St.Sylvester Central in Woodsfield, Ohio
- High Schools
 - Beallsville High School in Beallsville, Ohio
 - Monroe Central High School in Woodsfield, Ohio
 - River High School in Hannibal, Ohio
- Career Center
 - Swiss Hills Career Center in Woodsfield, Ohio

See also

• National Register of Historic Places listings in Monroe County, Ohio

References

- 1. ^ "Ohio County Profiles: Monroe County" (http://www.odod.state.oh.us/research/FILES/S0/Monroe.pdf) (PDF). Ohio Department of Development. http://www.odod.state.oh.us/research/FILES/S0/Monroe.pdf. Retrieved 2007-04-28.
- * "Monroe County QuickFacts" (http://quickfacts.census.gov/qfd/states/39/39111.html). United States Census Bureau. http://quickfacts.census.gov/qfd/states/39/39111.html. Retrieved 2012-02-16.
- 3. ^ "Find a County" (http://www.naco.org/Counties/Pages/FindACounty.aspx) . National Association of Counties. http://www.naco.org/Counties/Pages/FindACounty.aspx. Retrieved 2011-06-07.
- 4. ^ "Monroe County data" (http://www.osuedc.org/profile_entrance.php?fips=39111&sid=0) . Ohio State University Extension Data Center. http://www.osuedc.org/profiles/profile_entrance.php?fips=39111&sid=0. Retrieved 2007-04-28.
- 5. ^ "Census 2010 U.S. Gazetteer Files: Counties" (http://www.census.gov/geo/www/gazetteer/files/Gaz_counties_national.txt) . United States Census. http://www.census.gov/geo/www/gazetteer/files/Gaz_counties_national.txt. Retrieved 2011-11-05.
- 6. http://marcellusdrilling.com/2012/01/correction-exxon-buys-25k-acres-of-utica-shale-leases-in-oh/
- 7. ^ "American FactFinder" (http://factfinder.census.gov) . United States Census Bureau. http://factfinder.census.gov. Retrieved 2008-01-31.
- 8. * "2005 Ohio Public Library Statistics:Statistics by County and Town" (http://winslo.state.oh.us/publib/2005_stats_by_county.xls). State Library of Ohio. http://winslo.state.oh.us/publib/2005_stats_by_county.xls. Retrieved october 3, 2006.

External links

- Monroe County Economic Development and Tourism (http://www.monroecountyohio.net/)
- Monroe County Public Library website (http://www.monroecounty.lib.oh.us/)

Retrieved from "http://en.wikipedia.org/w/index.php?title=Monroe_County,_Ohio&oldid=498696043"

Categories: Ohio counties | Monroe County, Ohio | 1813 establishments in the United States | Populated places established in 1813 | Ohio River counties

- This page was last modified on 21 June 2012 at 17:31.
- Text is available under the Creative Commons Attribution-ShareAlike License; additional terms may apply. See Terms of use for details.

Wikipedia® is a registered trademark of the Wikimedia Foundation, Inc., a non-profit organization.